Displaying Integrated or Combined Geospatial and Statistical Data

Pedro Diaz Muñoz, **Director Sectoral and regional statistics** 222 699 97 6 697 336 785 145 996 74 233 65 8 12 223 52 455 48 698 2 **European Commission – Eurostat**

125 447 58 633 26 98 7 102 330 255 10 125

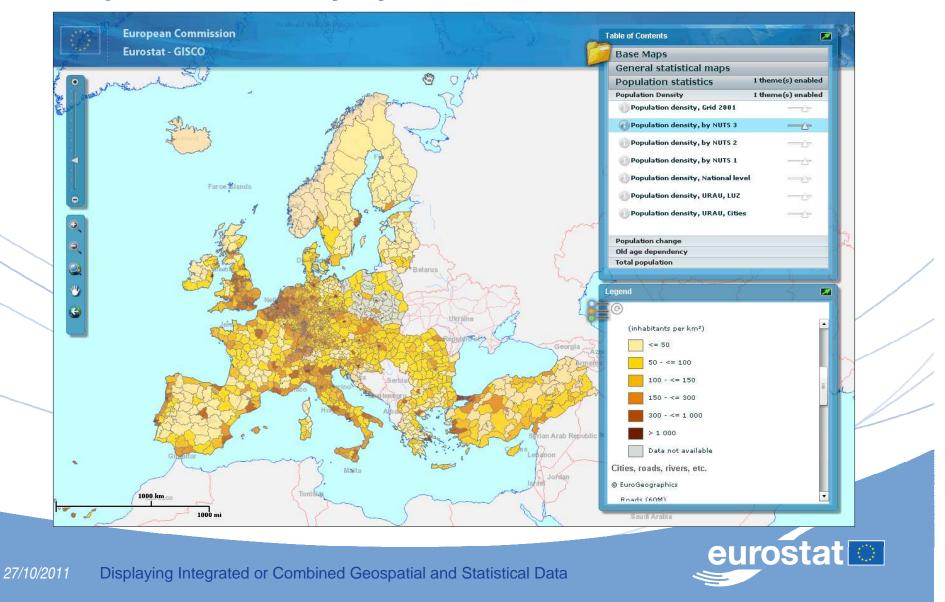


Some approaches for visualisation

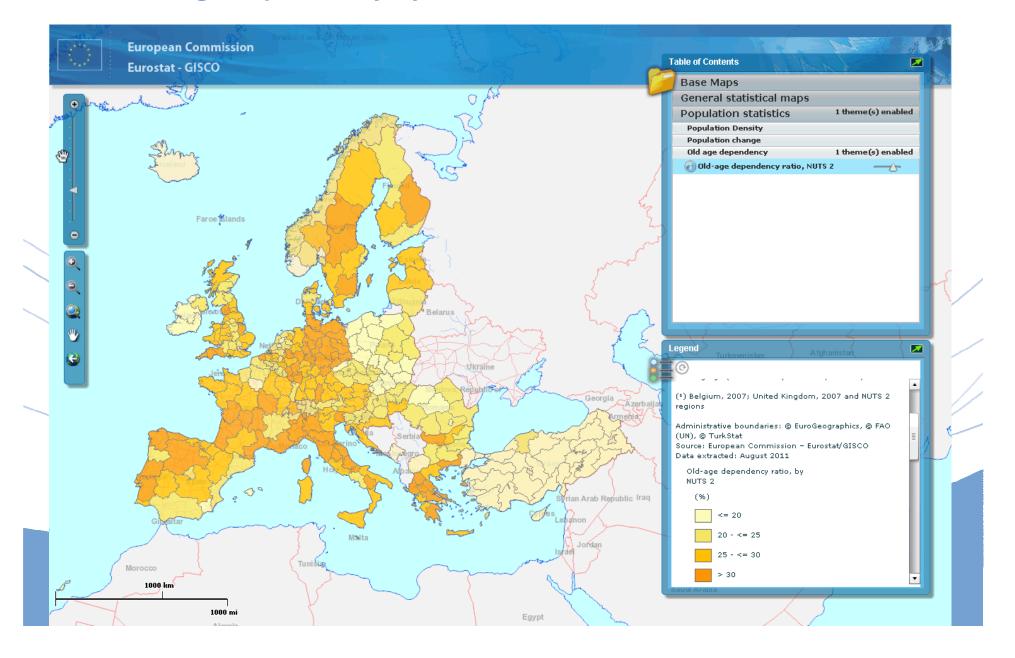
- Display statistical data on administrative areas
 Present micro-data as points in a map
 Superpose statistical and geospatial layers
 Display statistical data on non administrative areas
 - Define areas based on statistical micro-data



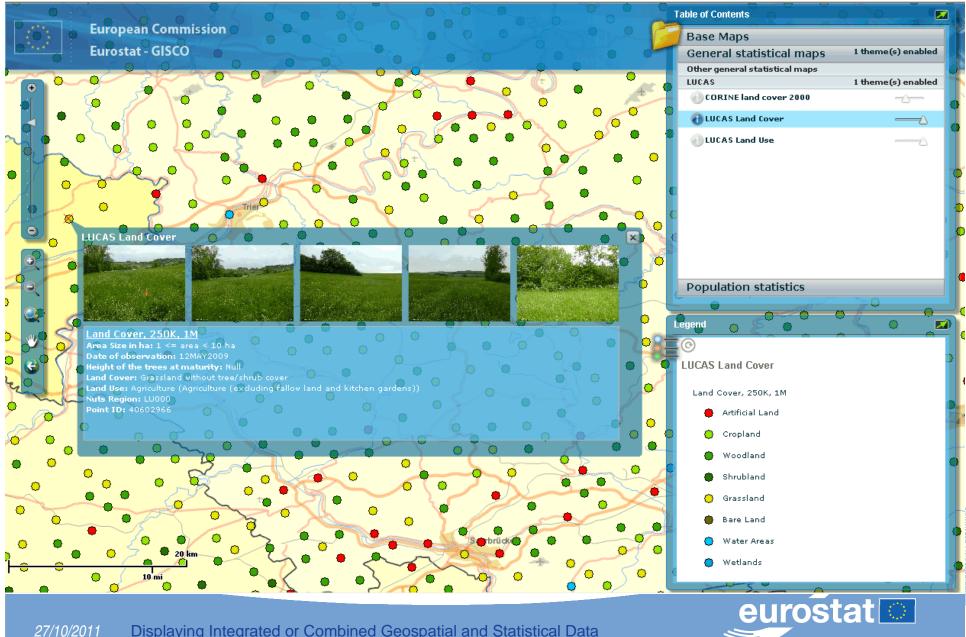
Statistical data on administrative areas: Population density by NUTS 3



Statistical data on administrative areas: Old age dependency by NUTS 2

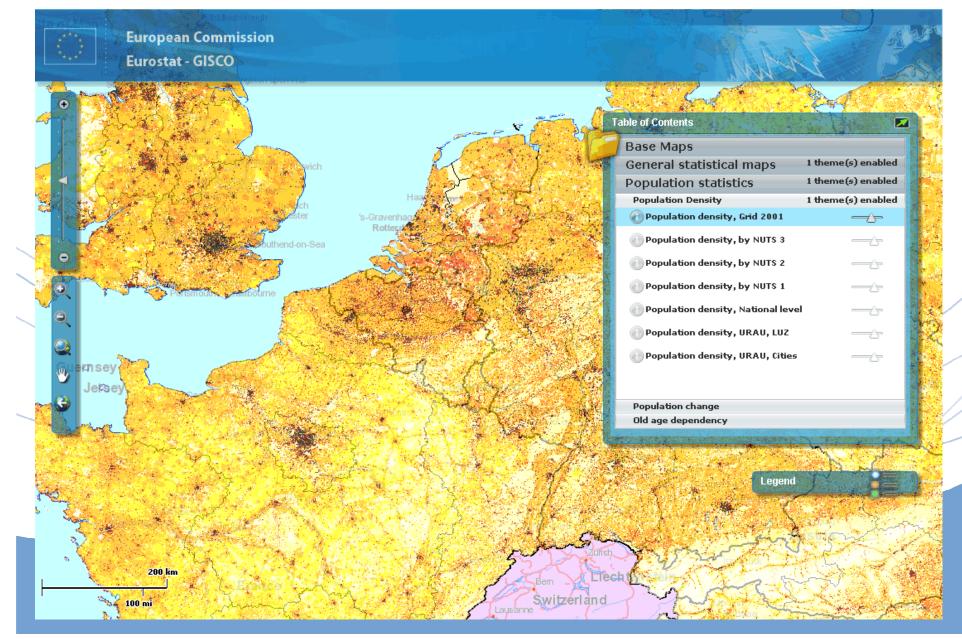


Land Use and Cover Area frame Survey, 2009

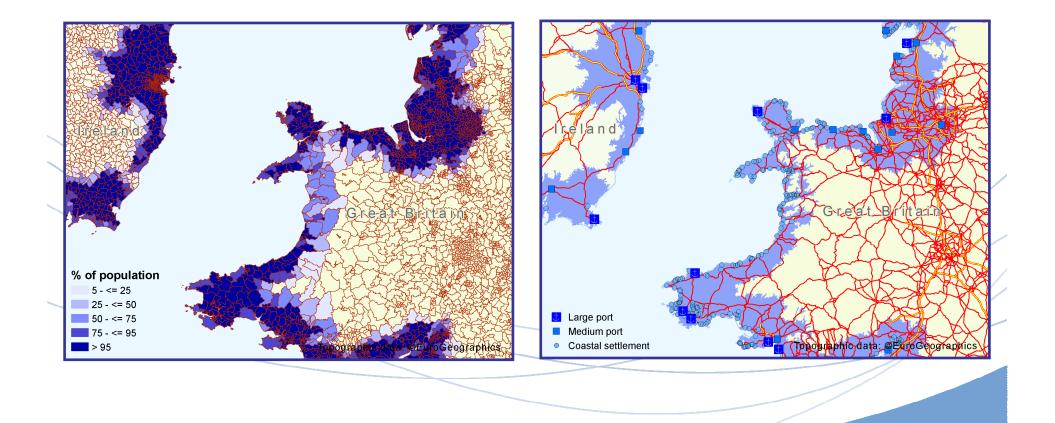


Displaying Integrated or Combined Geospatial and Statistical Data

Population density grid, 2001



Boundaries based on statistical and geospatial data (Maritime service areas)



eurostat 🖸

Enablers

- The INSPIRE Directive
 - Data harmonisation
 - Data discovery
 - Shared information services
- The INSPIRE portal
 - Common entry point for geospatial and statistical info
 - In the EC about 80 datasets now accesible
 - EEA, JRC, AGRI, REGIO main data owners
- The display tools



Geospatial data at the Commission: discover, view and download

| European Commission eurostat INSPIRE@ | European Commission | | | | About this site FAQ Legal notice Conta | | |
|--|---|------------------|--------------------|--|--|--|--|
| Start Browse Search | Favourites | Manage Metadata | Administration | Map Viewer | Fitter of the second se | | |
| Map Gallery | | | | | Quick-Launch | | |
| Land Cover Population Grid Geology of Geolog | of Europe | Satellite images | LUCAS Land Use 200 | 9 Show All | My Saved Maps test My Saved Searches No search criteria were saved yet. You can do so by clicking "Save Search Criteria" on the search | | |
| Browse Metadata or new users, browsing is the recommended option for discovering netadata describing spatial data resources. Browse Now | sers, browsing is the recommended option for discovering Use this quick search describing spatial data resources. | | | scover spatial resources, or use the Advanced Search | | | |
| Recently Added Data | | | | | | | |
| 8 Natura 2000 sites (restricted) - Protected Sites - Data set | | | * A | dd to favourites | | | |
| Natura 2000 sites (restricted) - Protected sites - View ■ | | | | dd to favourites | | | |
| 🕞 Hydrogeological Map of Europe, scale 1 : 1,500,000 (IHME1500) - Geology - View 🖪 | | | * A | dd to favourites | | | |
| NUTS 2006, Level 2 - Statistical Units - View 🗉 | | | | dd to favourites | | | |
| 🕞 OpenStreetMap (OSM) - Transport Networks - View ⊞ | | | * A | dd to favourites | | | |

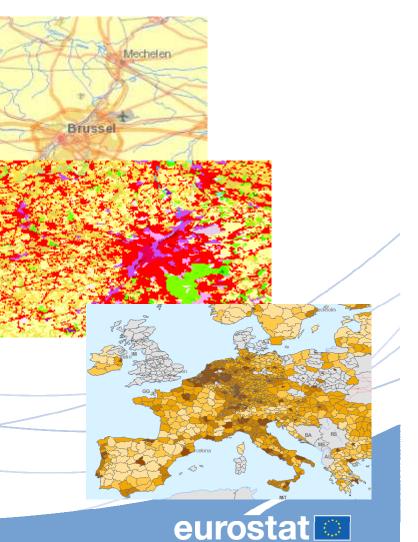


INSPIRE@EC: Geographic information in the Commission

- Reference information:
 - Administrative boundaries,
 - Transport, hydrography,
 - Geology, elevation.

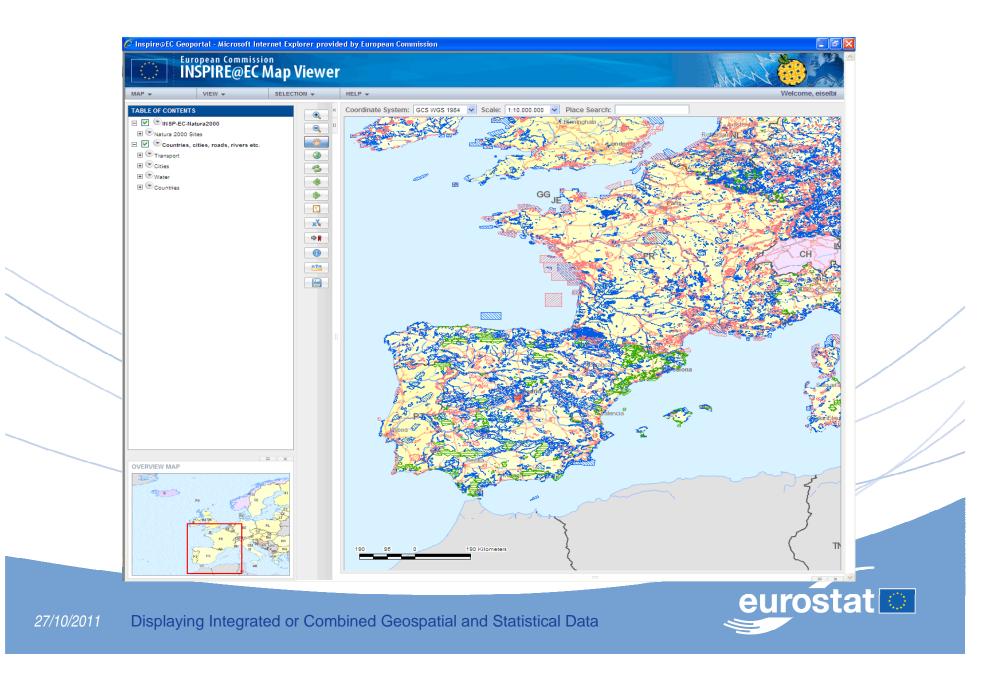
Thematic information:

- Regional policies,
- Farm accountancy,
- Sea basin cooperation programmes,
- Environmental monitoring,
- Statistical units, urban audit, population,
- Nature protection,
- Land use, land cover,
- Utilities Energy.





INSPIRE superposed display: Eurostat, EEA data



Thank you for your attention!

eurostat

27/10/2011 Displaying Integrated or Combined Geospatial and Statistical Data